City of Hartford The Neighborhood Conditions Report

A Catalog of our Anti-Blight Activity Quarterly Period Ending June 30, 2011

City of Hartford The Neighborhood Conditions Report





A Catalog of our Anti-Blight Activity

Quarterly Period Ending June 30, 2011

Table of contents and definitions

•	Chapter One-	Active Properties	Page	3
•	Chapter Two-	Working Properties	Page	25
•	Chapter Three-	Monitoring Properties	Page	61
•	Chapter Four-	Completed Properties	Page	67

Definitions:

- Active- meaning progress is being made towards putting the property back into a useful condition, or antiblight citations are being enforced and nearing resolution through the Anti Blight Ordinance. (Chapter 1)
- Working- meaning that enforcement of a violation(s) is in progress. (Chapter 2)
- Monitoring- meaning that the property has come to the attention of the Neighborhood Conditions
 committee or staff and is in the process of enforcement activity or that the property has had activity in the
 past and is now being watched. (Chapter 3)
- **Completed** meaning the property has been put back into a useful condition and is no longer subject of any enforcement actions through the Anti Blight Ordinance or other City Ordinances or Codes. (Chapter 4)
- ATFS-American Tax Funding Servicing
- NINA (Northside Institutions Neighborhood Alliance)
- SINA(Southside Institutions Neighborhood Alliance)
- RFP-Request for Proposal,

Chapter One

ACTIVE PROPERTIES

Active- meaning progress is being made towards putting the property back into a useful condition, or anti-blight citations are being enforced and nearing resolution through the Anti Blight Ordinance.

Summary of Actions

<u>Properties</u>	Actions
85 Barbour Street	Initiated anti-blight actions on September 19, 2008 and fines on November 6, 2008, Initiated demolition proceedings January 2, 2010 and completed demolition on April 19, 2010, City foreclosed on property-November 7, 2010, deed to City of Hartford recorded-January 3, 2011. July 2011 will be offered for RFP. Slide #7.
135 Barbour Street	Initiated anti-blight actions on September 19, 2008 and fines on November 6, 2008. Initiated demolition proceedings February 19, 2009 and demolished on August 3, 2009, City foreclosed on property –September 23, 2010. July 2011 will be offered for RFP. Slide #8.
217 Beacon Street	Initiated anti-blight actions on November 5, 2009, and fines on February 10, 2010. Slide #9.
270 Edgewood Street	Initiated anti-blight actions on August 20, 2009 and fines on November 6, 2010. Slide #10.
109 Enfield Street	Initiated anti-blight actions May 3, 2011 and fines on June 8, 2011. Case # 21165. Slide # 11
280 Enfield Street	Initiated anti-blight actions May 3, 2011 and fines on June 7, 2011. Case # 21166. Slide # 12
42 Francis Avenue	Initiated anti-blight actions on August 20, 2009, and fines on September 10, 2009, Owner appealed and fines were upheld \$56,600.00, City foreclosed on property March 3, 2010. Slide #13.
52 Franklin Avenue	Initiated anti-blight actions on November 5, 2009, and fines on February 10 2010. City of Hartford initiated foreclosure August 16, 2010. Obtained title by deed in lieu of foreclosure. Vol-6442, Pg. 37, Recorded – May 10,2011. Slide #14
638 Garden Street	Initiated anti-blight actions May 3, 2011 and fines on June 3, 2011. Case # 21159. Slide # 15

Monitoring

Active

Summary of Actions

<u>Properties</u>	Actions
370 Laurel Street	Initiated Anti-blight actions on August 27,2009, Initiated Anti-blight Fines on November 12, 2009, Citation issued June 18, 2010, Owner appealed August 12, 2010- \$19,600.00 in fines were upheld, Owner appealed to Superior Court Trial date of August 2, 2011. Slide #16.
1161 Main Street	The City of Hartford has obtained title to property and the building has been demolished. Slide #17.
130 New Park Aver	Initiated anti-blight actions on November 5, 2009 and fines on February 10, 2010, City of Hartford took title in lieu of foreclosure on November 7, 2010, Approximately \$94,000 of remediation liens. Building is under contract to be demolished. Considering packaging property with 128-126 New Park Avenue and 8-10 Francis Court for RFP sale. Slide #18.
1556 Park Street	Initiated anti-blight actions on November 5, 2009 and fines on February 10, 2010, Initiated foreclosure actions. Slide #19.
142 Park Terrace	Initiated anti-blight actions on November 5, 2009 and fines on January 19, 2010, City initiated demolition proceedings July 23, 2010 and demolished building on July 30, 2010, Owner is maintaining the property. Slide #20
65 Pliny Street	Initiated Citation actions on October 29, 2008 and fines on November 6, 2008. City foreclosed on property-August 23, 2010, deed to City of Hartford recorded-September 27, 2010, Initiated demolition proceedings November 12, 2010, and completed on December 9, 2010. Considering combining with adjacent property for RFP sale. Slide #21.

Summary of Actions

<u>Properties</u>	<u>Actions</u>
40 Webster Street	Initiated anti-blight actions on September 1,, 2009 and fines on October 1, 2009. Owner is obtaining refinancing for rehabilitation of building as of December 1, 2010 City financing is in place. Owner obtained Lead report on June 21, 2011 and applied for building permit March 29, 2011. Slide #22.
605 Wethersfield Ave	Initiated anti-blight actions May 3, 2011 and fines on June 8, 2011. Case # 21123. Slide # 23.
445 Zion Street	Initiated Anti-blight actions on June 26, 2008, Initiated Anti-blight Fines August 8, 2008, City of Hartford took title to property on August 21, 2009, Request For Proposals for property was issued with no response. Will be included in new RFP July, 2011. Slide #24.

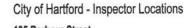
85 Barbour Street-Northeast





Property was demolished, November 7, 2010 City obtained Title Recorded January 3, 2011, Vol-6409, Page-24. July 2011 will be offered for RFP

135 Barbour Street-Northeast







Property was demolished by the City of Hartford on August 3, 2009 and has taken title to the property as of Sept. 23, 2010 Vol. 6377 Pg. 104. July 2011 will be offered for RFP

217 Beacon Street-West End







City conducted re-inspection of property on December 16, 2010. Owner granted access to the interior of the property. Owner is still trying to assemble documentation to show that it is not feasible to renovate the property. Owner is marketing the property.

270 Edgewood Street-Northeast





Property transferred ownership. Heavy snow caused roof and wall failure, Building demolished by owner and is in process of site clean up.

109 Enfield Street-Northeast

City of Hartford - Building Location

109 Enfield Street



City of Hartford - GIS Services Printed on Tue, Jun 28 2011 08:00:38 AM



Vacant building. Inspected on May 3, 2011. Started Anti-Blight citations on June 8, 2011. Case # 21165

280 Enfield Street-Northeast

City of Hartford - Building Location 280 Enfield St.







Vacant building. Inspected on May 3, 2011. Started Anti-Blight citations on June 7, 2011. Case # 21166

Active Working Monitoring

42 Francis Avenue-Parkville

City of Hartford - Inspector Locations

42 Francis Avenue





City of Hartford took title on March 3, 2010 as a result of foreclosure . July 2011 will be offered for RFP

52 Franklin Avenue-Barry Square

City of Hartford - Inspector Locations

52 Franklin Avenue





The City of Hartford obtained title by deed in lieu of foreclosure Vol-6442, Pg. 37, Recorded –May 10,2011. Housing division is identifying potential developers.

638 Garden Street-Northeast

City of Hartford - Building Location

638 Garden St.

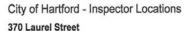


City of Hartford - GIS Services Printed on Tue Jun 21 2011 10:16:01 AM.



Vacant building. Inspected on April 26, 2011. Started Anti-Blight citations on June 3,2011. Case # 21159

370 Laurel Street-Asylum Hill








On 12/11/09 hearing officer rendered a decision in favor of the City of Hartford for \$7,200. Superior Court granted Mr. Lewis a trial regarding his appeal. Trial date set for Aug. 2,2011.

1161 Main Street-Downtown





The City of Hartford has obtained title to property and building has been demolished.


130 New Park Avenue-Parkville





Building was demolished March 21, 2011. Property was offered in combination with three adjacent properties for RFP. City received several proposals that are under review at this time.

1556 Park Street-Parkville





Initiated anti- blight activity on November 5, 2009. Property is in foreclosure.

142 Park Terrace-Frog Hollow

City of Hartford - Building Location

142 Park Terrace





Initiated anti-blight actions on November 5, 2009 and fines on January 19, 2010, City initiated demolition proceedings July 23, 2010 and demolished building on July 30, 2010, Owner is maintaining the property.

65 Pliny Street-Northeast

City of Hartford - Inspector Locations 65 Pliny Street





Property demolished and title taken on 8/31/2010. July 2011 will be offered for RFP.

40 Webster Street-Barry Square

City of Hartford - Inspector Locations

40 Webster Street





Initiated anti-blight actions on September 1,, 2009 and fines on October 1, 2009. Owner is obtaining refinancing for rehabilitation of building as of December 1, 2010 City financing is in place. Owner obtained Lead report on June 21, 2011 and applied for building permit March 29, 2011

605 Wethersfield Avenue-South End

City of Hartford - Building Location 605 Wethersfield Ave





City of Hartford - GIS Services Printed on Tue Jun 21 2011 10:08:13 AM

Initiated anti-blight actions May 3, 2011 and fines on June8, 2011. Case # 21123.

445 Zion Street-Behind The Rocks

City of Hartford - Building Location

445 Zion Street



City of Hartford - GIS Services Printed on Mon Jun 27 2011 04:57:17 PM.



City of Hartford took title on 8/21/09. The City is seeking a competent developer to restore and reuse this historic brick building for residential use. The City has committed up to \$200,000 in HOME funding for this project. July 2011 will be offered for RFP.

Chapter Two

WORKING PROPERTIES

Working- meaning that enforcement of a violation(s) is in progress.

Working Properties

#27				
#28				
#29				
#30				
#31				
#32				
#33				
#34				
#35				
#36				
#37				
#38				
#39				
#40				
#41				
#42				
#43				
#44				
#45				
#46				
#47				
#48				
#49				
#50				
60-70 Popieluszko Court (a.k.a. Capewell) #51				
#52				
#53				
#54				

292 Vine Street	#55
100 Walnut Street	#56
1000 Wethersfield Avenue	#57
710 Windsor Street	#58
41-45 Wolcott Street	#59
47-49 Wolcott Street	#60

Active Working Monitoring

166 Affleck Street-Frog Hollow

City of Hartford - Building Location

166 Affleck Street



City of Hartford - GIS Services Printed on Wed Jun 29 2011 09:40:14 AM



27

Vacant property. ATF has purchased tax liens. SINA has expressed interest in the property.

890 Albany Avenue-Upper Albany

City of Hartford - Building Location

890 Albany Avenue



City of Hartford - GIS Services Printed on Wed Jun 29 2011 09:25:13 AM



Boarded up building.

51 Barbour Street-Northeast

City of Hartford - Building Location

51 Barbour Street





Property is under consideration for Anti-Blight actions. New owner as of March 16, 2011

156 Bartholomew Avenue-Behind The Rocks

City of Hartford -Building Locations
156 Bartholomew Avenue





30

Unsafe Structure violation issued by building inspector on May 10, 2011. Case # 21177

160 Bartholomew Avenue-Behind The Rocks

City of Hartford -Building Locations 160 Bartholomew Avenue







31

Unsafe Structure violation issued by building inspector on May 10, 2011. Case # 21176

182 Benton Street-Barry Square

City of Hartford - Building Location

182 Benton Street







32

Fire on November 13, 2010 damaged building. Building has been demolished as of May 2, 2011.

647 Broadview Terrace-Behind The Rocks







33

Inspection on December 1, 2010 by Public Works determined that the tree in the front yard was dead and posed a hazard to the public.

387 Capitol Avenue-Frog Hollow

City of Hartford - Building Location

166 Affleck Street



City of Hartford - GIS Services Printed on Wed Jun 29 2011 09:40:14 AM.



Mixed use property. Owner is unresponsive

65 Center Street-Clay Arsenal

City of Hartford - Building Locations

65 Center Street



City of Hartford - GIS Services Printed on Tue Jul 12 2011 03:32:45 PM



Vacant property. New owner as of March 2011. Building permit issued on March 30, 2011 for roof repairs.

118 Franklin Avenue-Barry Square



118 Franklin Avenue



Chi of Uneffeet CIC Continue Drieted on Man Inc 2 2011 0504:27 DM



36

Owner demolished property. Owner is marketing property.

280 Garden Street-Northeast

City of Hartford - Building Location

280 Garden Street



City of Hartford - GIS Services Printed on Wed Jun 29 2011 09:12:41 AM.



37

Fire damaged vacant building. Owner will correct violations.

479 Garden Street-Northeast

City of Hartford - Building Location

479 Garden Street



City of Hartford - GIS Services Printed on Wed Jun 29 2011 08:49:05 AM.



Bank is trying to dispose of property. Contact the Housing Division at 860-757-9057 for purchase information.

544 Garden Street-Northeast

City of Hartford - Building Location

544 Garden St.







Vacant 3 family HUD owned. Housing Division is looking to fund possible rehabilitation of site.

439 Hillside Avenue-South West

City of Hartford - Building Location

439 Hillside Avenue



City of Hartford - GIS Services Printed on Wed Jun 29 2011 09:26:58 AM.



Fire Damaged Building on February 10, 2011.

296 Homestead Avenue-Upper Albany

City of Hartford - Building Location

296 Homestead Avenue







DEP working with owner to clean property.

11-13 Judson Street-Northeast

City of Hartford - Building Locations

11-13 Judson Street







New owner purchased property January 20, 2011. Owner was issued building permit on April 14, 2011, to re roof

147 Lawrence Street-Frog Hollow

City of Hartford - Building Locations

147 Lawrence Street



City of Hartford - GIS Services Printed on Wed Jul 13 2011 08:04:57 AM.



New owner August 11, 2010. He obtained permits for renovations March 2011.

10 Liberty Street-Clay Arsenal

City of Hartford - Building Locations 10 Liberty Street



City of Hartford - GIS Services Printed on Tue Jul 12 2011 03:21:15 PM.



44

Building was purchased by Corp. For Independent Living, (CIL). Property is being rehabilitated as a two family owner occupied dwelling with funding from the Housing Division.

1355 Main Street-Downtown





45

City of Hartford - GIS Services Printed on Mon Jan 3 2011 05:28:52 PM.

New property owner as of 12/11/10. Owner attempting to secure financing for rehab.

1-7 Myrtle Street-Asylum Hill

City of Hartford - Building Location

1-7 Myrtle Street







City of Hartford is pursuing acquisition of property through the eminent domain process.

19 Oakland Terrace-Upper Albany

City of Hartford - Inspector Locations

19 Oakland Terrace







47

Vacant building. ATFS is in process of foreclosing on property.

9-11 Orange Street-Parkville

City of Hartford - Building Locations

9-11 Orange Street







Fire damaged building, Owner has hired a contractor to rehabilitate the building. Building permit was issued on May 4, 2011. Work is proceeding.

204 Park Street-Frog Hollow

City of Hartford - Building Location

204 Park Street



City of Hartford - GIS Services Printed on Thu Jul 7 2011 09:31:05 AM.



Monitoring apartment occupancy

69 Pliny Street-Northeast

City of Hartford - Building Location

69 Pliny Street



City of Hartford - GIS Services Printed on Wed Jun 29 2011 08:08:21 AM



Building was purchased by Corp. For Independent Living, (CIL). Property is being rehabilitated as a two family owner occupied dwelling with funding from the Housing Division.

60-70 Popieluszko Court-Sheldon-Charter Oak





51

Property has new Owner. Housing Division is working with owner to identify rehabilitation possibilities.

3-5 Putnam Heights-Frog Hollow

City of Hartford - Building Location

3-5 Putnam Heights



City of Hartford - GIS Services Printed on Wed Jun 29 2011 08:00:02 AM.



Property transferred to new owner December 20, 2010. Owner has applied for permits to begin rehabilitation and re occupancy of six units.

26-28 Putnam Heights-Frog Hollow

City of Hartford - Building Location

3-5 Putnam Heights







Property was demolished due to fire damage February 18, 2011. Property is currently vacant

55 Tower Avenue-Northeast

City of Hartford - Inspector Locations

55 Tower Avenue



City of Hartford - GIS Services Printed on Mon Jan 3 2011 04:36:45 PM



City of Hartford took title on Sept.27, 2010 and property has been demolished by the City of Hartford. Housing considering different development options. . July 2011 will be offered for RFP.

292 Vine Street-Northeast

City of Hartford - Building Location


292 Vine Street





Owner has obtained permits and continues construction. Funding provided by the Housing Division

100 Walnut Street-Clay-Arsenal





Property clean and secure

1000 Wethersfield Avenue-South End

City of Hartford - Inspector Locations





57

Property clean and secure

710 Windsor Street-Clay Arsenal

City of Hartford - Inspector Locations

710 Windsor Street





58

New owners as of March 2011. Owners have applied for building permits.

41 -45 Wolcott Street-Frog Hollow

City of Hartford - Inspector Locations

41-45 Wolcott Street







59

New owners, SINA(Southside Institutions Neighborhood Alliance) as of April 27, 2011 and are working with the Housing Division to fund the redevelopment of the property for Homeownership

47-49 Wolcott Street-Frog Hollow

City of Hartford - Inspector Locations

47-49 Wolcott Street





60

New owners, SINA(Southside Institutions Neighborhood Alliance) as of April 27, 2011 and are working with the Housing Division to fund the redevelopment of the property for Homeownership

Chapter Three

Monitoring Properties

Monitoring- meaning that the property has come to the attention of the Neighborhood Conditions committee or staff and is in the process of enforcement activity or that the property has had activity in the past and is now being watched.

<u>Proper</u>	ties being Monitored				
9-11	Acton St	117-119	Babcock St	66	Bliss St
49	Acton St	47	Barbour St	279	Blue Hills Ave
53	Acton St	79	Barbour St	527	Blue Hills Ave
24	Addison St	107	Barbour St	621	Blue Hills Ave
17	Adelaide St	129	Barbour St	197	Bond St
25-27	Adelaide St	139	Barbour St	68	Bonner St
30	Adelaide St	52	Barker St	755	Broad St
53	Adelaide St	130	Barker St	873	Broad St
185	Affleck St	69-71	Bartholomew Ave	889	Broad St
246	Albany Ave	152	Bartholomew Ave	900	Broad St
270	Albany Ave	58	Bates St	951	Broad St
292	Albany Ave	32	Bedford St	1004-1012	Broad St
481	Albany Ave	41, 45, 51, 61	Bedford St	1080	Broad St
790	Albany Ave	179	Bellevue St	1087	Broad St
964	Albany Ave	36	Belmont St	1180	Broad St
1023	Albany Ave	42	Belmont St	1211	Broad St
1496	Albany Ave	17-19	Benton St	48	Brook St
39	Allen Pl	35	Benton St	151	Brook St
529	Ann St	38	Benton St	13	Brown St
35	Annawan St	53	Benton St	22	Brown St
101	Ansonia	56	Benton St	159	Brown St
70	Ashford	18	Bliss St	21	Brownell St
51	Babcock St	45	Bliss St	15	Burnham St
64-66	Babcock St			23	Burnham St

202	Burnham St	272	Cleveland Ave	16-18	Elmer St
19	Bushnell St	83	Colebrook St	270	Enfield St
45	Bushnell St	181	Collins St	280	Enfield St
65-67	Cabot St	92	Coolidge St	284	Enfield St
170	Campfield Ave.	9-11	Deerfield Ave	10	Fales St
147	Capen St	67	Deerfield Ave	267	Farmington Ave
159	Capen St	41	Douglas St	49	Fenwick St
170	Capen St	86-88	Earle St	194	Flatbush Ave
177	Capen St	103	Earle St	26	Franklin Ave
180	Capen St	47	Eaton St	35	Franklin Ave
186	Capen St	17	Eastford St	36	Franklin Ave
194	Capen St	20	Easton St	161	Franklin Ave
195-207	Capen St	19	Edgewood St	166	Franklin Ave
208	Capen St	119	Edgewood St	184-186	Franklin Ave
209	Capen St	172	Edgewood St	428	Franklin Ave
784	Capitol Ave	419	Edgewood St	484	Franklin Ave
49	Catherine St	436	Edgewood St	503	Franklin Ave
24	Chadwick St	439	Edgewood St	585	Franklin Ave
46	Charlotte St	443-445	Edgewood St	603	Franklin Ave
84	Chestnut St	483	Edgewood St	217	Freeman St
89	Chestnut St	498-500	Edgewood St	207	Garden St
131	Clark St	35	Ellsworth St	272	Garden St
25	Clermont St	130	Ellington St	304	Garden St
30	Clermont St			308	Garden St
123	Cleveland Ave				
123	Cicvelana Ave				

63

501	Garden St	275	High St	368	Laurel St
516	Garden St	515	Hillside Ave	71	Ledger St
548	Garden St	158	Homestead Ave	40	Liberty St
606	Garden St	193	Homestead Ave	52	Liberty St
626-628	Garden St	196	Homestead Ave	17	Lincoln St
634	Garden St	199	Homestead Ave	46	Lisbon St
712	Garden St	424	Homestead Ave	52-54	Loomis St
754-756	Garden St	47-49	Huyshope Ave	83	Love Lane
762	Garden St	35	Irving St	102	Love Lane
28	Gillett St	94	Irving St	57-59	Madison Ave
4	Gilman St	18	James St	65	Madison Ave
34	Girard Ave	72	James St	71	Madison Ave
49	Grand St	138	Jefferson St	64	Madison St
67	Green St	56	Judson St	65	Madison St
44	Guilford St	67	Judson St	168	Madison St
191	Goodrich St	68	Judson St	59	Magnolia St
144	Greenfield St	90	Kibbe St	88	Magnolia St
214	Hamilton St	94	Kibbe St	160	Magnolia St
71	Hanmer St	8-10	Lawrence St	204	Magnolia St
23	Harbison Ave	72	Lawrence St	208	Magnolia St
11	Harper St	157	Lawrence St	17-19	Mahl Ave
12	Harper St	284	Laurel St	2285	Main St
19	Harper St	360	Laurel St	2292-2300	Main St
79	Hartland St	366	Laurel St		
80	Hawthorne St				
223	High St				

2207	Main Ct	83	Mathar Ct	70	Orango Ct
2307	Main St		Mather St	70	Orange St
2335-2339	Main St	154	Mather St	220-226	Park St
3130	Main St	158	Mather St	265	Park St
3364	Main St	47	May St	287	Park St
208	Maple Ave	56	Morningside St West	585	Park St
541	Maple Ave	57	Mountford St	784	Park St
587	Maple Ave	36	Natick St	787	Park St
583	Maple Ave	10	Nelson St	854	Park St
736	Maple Ave	13-19	Nelson St	946	Park St
16	Marshall St	15-19	Nelson St	142	Park Terrace
20	Marshall St	96	Nelson St	174-176	Park Terrace
4	Martin St	128	Nelson St	37	Pliny St
42	Martin St	88	Nelson St	77	Pliny St
43	Martin St	96	Nelson St	89	Pliny St
51	Martin St	41	Nepaug St	53	Preston St
78	Martin St	79	Nepaug St	57	Preston St
83	Martin St	76	New Britain Ave	116	Preston St
138	Martin St	249	New Britain Ave	18	Putnam Hghts
140	Martin St	792	New Britain Ave	23-25	Putnam Hghts
158	Martin St	114	Nilan St	18-20	Putnam St
162	Martin St	66	Oakland Terr	119	Putnam St
212	Martin St	88	Oakland Terr	131	Putnam St
255	Martin St	45	Olive St	68	Roosevelt St
52	Mather St			56	Saybrooke St

156	Sargeant St	63	Wadsworth St	799	Wethersfield Ave
199	Sargeant St	110	Walnut St	78	Whitmore St
241	Sargeant St	60	Ward St	15-17	Whitmore St
314	Sargeant St	158	Ward St	100	Whitney St
59	Seyms St	162	Ward St	143	Whitney St
187	Sigourney St	224	Washington St	147	Whitney St
353	Sigourney St	64	Wayland St	168	Whitney St
393	Sigourney St	28	Webster St	205	Whitney St
240	South St	32	Webster St	61	Wilbur St
171	South Whitney St	36	Webster St	67	Williams St
17-19	Squire St	144	West Euclid St	69	Williams St
1	Sterling St	330-332	West Preston St	97	Williams St
35	Standish St	22	Westland St	168	Wilson St
36	Standish St	143	Westland St	32	Windham St
129	Standish St	154-158	Westland St	806	Windsor St
154	Standish St	213	Westland St	28	Wolcott St
90	Stone St	214	Westland St	401-403	Woodland St
439	Summit St	109	Wethersfield Ave	12	Woodstock St
462	Summit St	198	Wethersfield Ave	560	Zion St
433	Summit St	353	Wethersfield Ave	576A	Zion St
260	Terry Road	641	Wethersfield Ave		
15-17	Townley St	660	Wethersfield Ave		
249	Victoria	709	Wethersfield Ave		
184	Vine St				
232	Vine St				
53	Wadsworth st				

Chapter Four

Completed Properties

Completed- meaning the property has been put back into a useful condition and is no longer subject of any enforcement actions through the Anti Blight Ordinance or other City Ordinances or Codes.

Completed Properties

87 Atwood Street	NINA (Northside Institutions Neighborhood Alliance) in collaboration with the City partially demolished and reconstructed building. Building is now a two family owner occupied dwelling. Slide # 69
20 Charter Oak Place	Initiated Anti-blight actions October 2010 Resolved January 2011 Slide # 70
398 Franklin Avenue	Initiated anti-blight actions on September 19, 2008 and fines on November 6, 2008, under the original Anti Blight ordinance. Re inspected under the revised Anti Blight Ordinance and initiated Anti-blight actions on September 1, 2009, initiated Anti-blight Fines on October 7, 2009, Total blight fines \$110,316.00, Initiated Foreclosure sale July 24, 2010, Court approved sale August 16, 2010, New owner is maintaining the property and started to reconstruct the property as commercial on ground floor and residential use on upper floor. Slide #71.
303 Hillside Avenue	Building was purchased by Corp. For Independent Living,(CIL) . Property has been rehabilitated as a Single family owner occupied dwelling with funding from the Housing Division. Slide # 72
42 Liberty Street	Building was purchased in 2008 and permits issued December 2008 to reside and rehabilitate the building. Slide # 73
990 Wethersfield Avenue	Building was purchased in 2008 and permits issued July 7, 2009 to convert into Apartments Owner obtained Temporary Certificate of Occupancy April 12, 2011 and is working on site improvements. Slide #74

Completed

87 Atwood Street-Asylum Hill




87 Atwood Street





NINA (Northside Institutions Neighborhood Alliance) in collaboration with the City partially demolished and reconstructed building. The two units are Owner Occupied as of June 2011

20 Charter Oak Place-Sheldon-Charter Oak





Initiated Anti-blight actions October 2010. Owner resolved violations January 2011

398 Franklin Avenue-South End

City of Hartford - Inspector Locations

398 Franklin Avenue



City of Hartford - GIS Services Printed on Mon Jan 3 2011 03:27:34 PM.



New owners have evicted previous owner. Permits granted March 14, 2011 for Commercial use ground floor and Residential use second floor. Construction is ongoing.

303 Hillside Avenue-Behind The Rocks

City of Hartford - Building Location

303 Hillside Avenue



City of Hartford - GIS Services Printed on Thu Jun 30 2011 02:25:57 PM



Building was purchased by Corp. For Independent Living,(CIL). Property has been rehabilitated as a Single family owner occupied dwelling with funding from the Housing Division.

42 Liberty Street-Clay Arsenal

City of Hartford - Building Locations

42 Liberty Street



City of Hartford - GIS Services Printed on Wed Jul 13 2011 12:09:16 PN



Building was purchased in October 2008 and permits issued December 2008 to reside and rehabilitate the building.

990 Wethersfield Avenue-South End

City of Hartford - Inspector Locations

990 Wethersfield Avenue



City of Hartford - GIS Services Printed on Mon Jan 3 2011 05:09:15 PM



Building was purchased in 2008 and permits issued July 7, 2009 to convert into Apartments Owner obtained Temporary Certificate of Occupancy April 12, 2011and is working on site improvements